FEBRUARY 4, 2020

Thoughts on the Role of Standards in Flood Resilient Stormwater Management

Self Serve

Diese

Tim Hortons

DRIVE THRU

1149

Bert van Duin, M.Sc., P.Eng.

© 2019 CSA GROUP | ALL RIGHTS RESERVED.

Bert van Duin, M.Sc., P.Eng.

Drainage Technical Lead, City of Calgary Water Resources <u>bert.vanduin@calgary.ca</u> (403) 268-6449

AFFILIATIONS

Assistant Adjunct Professor, Department of Civil Engineering, University of Calgary Adjunct Professor, Department of Civil Engineering, University of Alberta Chair, Technical Committee, *Green Infrastructure for Stormwater*, CSA Group Member, Technical Committee for *Flood Resilient Design for New Residential Communities*, CSA Group Member, Technical Committee for *Development, Interpretation and Use of Intensity-Duration-Frequency (IDF) information: Guideline for Canadian water resources practitioners*, CSA Group Member, Water Task Force of the Natural Resources Strategic Steering Committee, CSA Group Past President, Alberta Low Impact Development Partnership

PROFESSIONAL INTERESTS

Urban stormwater analysis, hydraulic design, sustainable development, water resources engineering





CSA Group Standards AREAS OF FOCUS



Ensuring the right peoplee are involved, the right voices are heard, and the right process is followed



•

•

•

members

approach

Types of Flooding





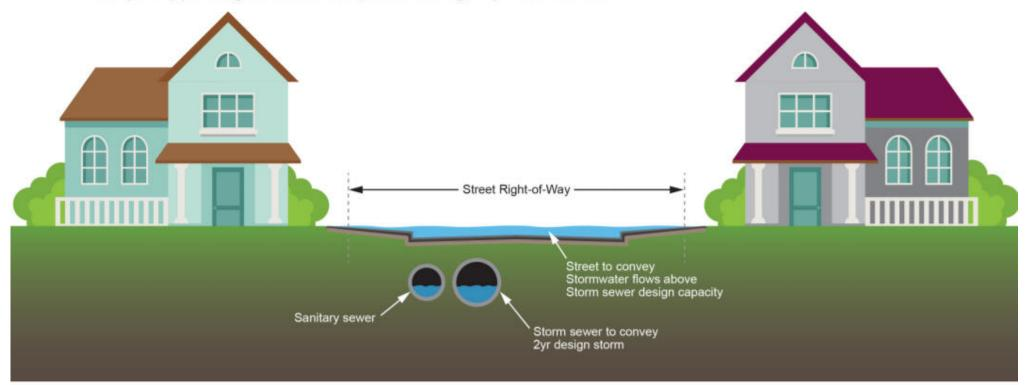
- Riverine Flooding
- Creek or Small Stream Flooding
- Subdivision Flooding





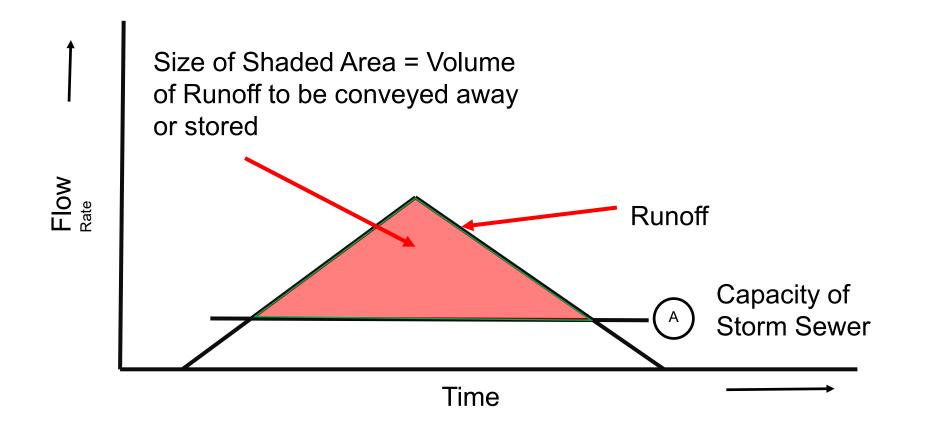
Storm System - Dual Drainage System Major (streets) and Minor (sewer pipes)

- Storm sewers (minor system) convey up to 1 in 2 year storms.
- Streets (major system) convey major storms that exceed the storm sewer capacity.
- · Temporary ponding on streets is expected during major rain storms.





Fundamentals of Stormwater Management






Types of Storage in our Communities

- Storage can be above ground or below ground
- When provided for an entire community it may help address the creek or small stream flooding





Two Standards for Flood Resilient Design of New Residential Communities





CSA W204:19 National Standard of Canada



Flood resilient design of new residential communities





Conseil canadien des normes

Needed interpretation



People should not get penalized in their insurance rates

When analyzed properly the surface inundation will be restricted to the intended flooding areas along our roadways or in parking lots.

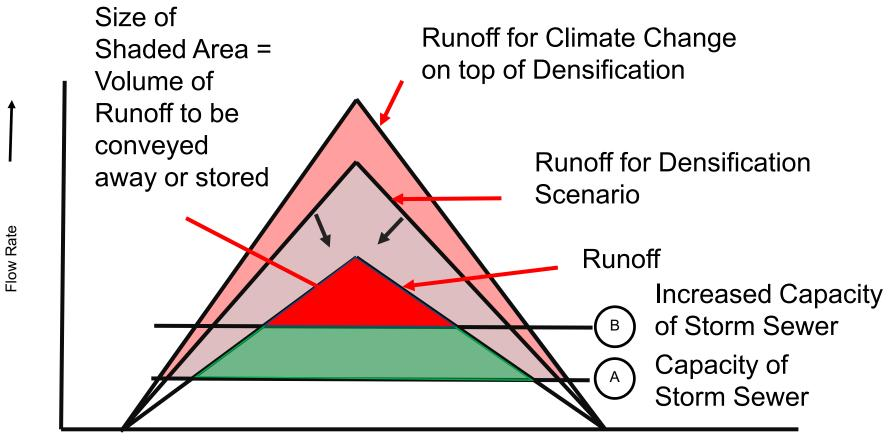




What about Flooding in Older, Existing Communities?



Fundamentals of Scorinwater Wattagement



Time



Some help has been made available



WEATHERING THE STORM:


DEVELOPING A CANADIAN STANDARD FOR FLOOD-RESILIENT EXISTING COMMUNITIES

NATALIA MOUDRAK AND DR. BLAIR FELTMATE INTACT CENTRE ON CLIMATE ADAPTATION JANUARY 2019





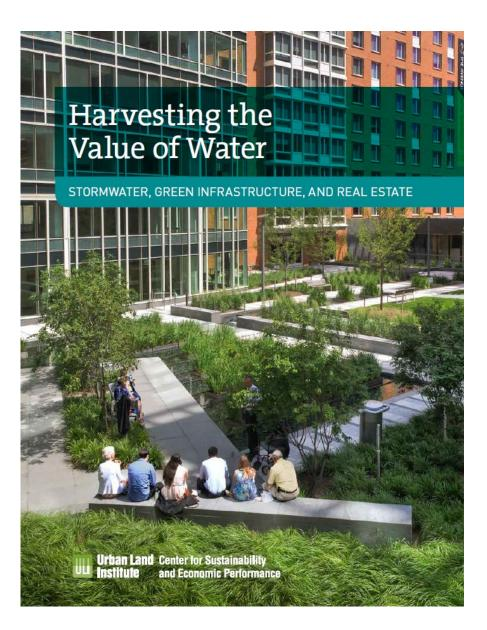
Role of Green Infrastructure



Credits: Alberta Low Impact Development Partnership and Southern Alberta Institute of Technology

Role of Green Infrastructure


After outlining the reasons that stormwater management is important to cities, this report introduces a series of real estate case studies, and a range of stormwater policies. The case studies come from location across the United States and present both innovations in stormwater management and positive financial, operational, or design outcomes.





Role of Green Infrastructure

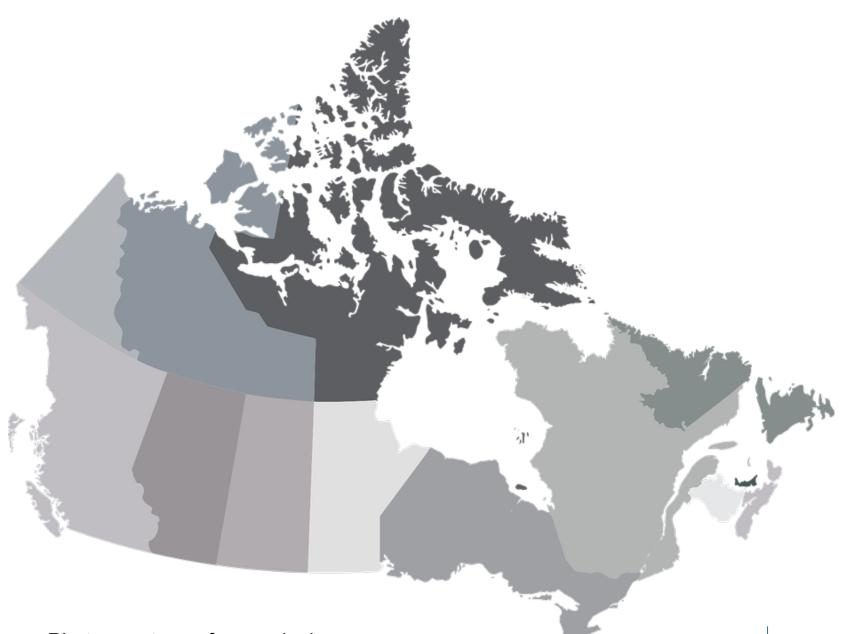
- We need a comprehensive toolbox of both conventional grey and green approaches
- Concerns expressed that insurers may have created barriers to the implementation of green approaches
- Appropriate standards are needed
- CSA has issued two bioretention standards but more are needed





Wide Perspective needed

- It is crucial that these standards reflect the diversity in green infrastructure across Canada
- This is a reflection of the variability in climate and hydrologic conditions across the country





Municipal Concerns

- Stormwater management has to address many other objectives as well (e.g., water quality, stream erosion, source water protection, groundwater recharge)
- Funds needed to cover mapping of riverine, small stream and pluvial community flooding and infrastructure upgrades
- Potential for societal unrest when maps are released
- Credit should be given as to when and where infrastructure upgrades are being implemented
- Lack of expectations re Level of Service in older communities
- Standards are needed, but even more so the understanding of what they reflect. Given Canada's diversity they cannot be a cookbook.
- Education is paramount
- Definition of what constitute assets may be a barrier




Opportunities to Collaborate

- Advocate for funding to cover mapping and infrastructure upgrades
- Dialogue on how infrastructure upgrades can be reflected in reduced insurance rates
- Support preparation and implementation of new standards
- Support preparation of cost-benefit analysis or triple bottom line tools
- Support research into innovative stormwater management, reflecting the diversity across Canada
- Support educational initiatives, specifically of citizens and businesses



Thank You



Thank you for your time, attention and interest!!

Bert van Duin, M.Sc., P.Eng. Drainage Technical Lead City of Calgary Bert.vanduin@calgary.ca (403) 268-6449

This presentation was prepared for general informational purposes only.

